


Ten Years of Progress

CHRIS



ICAM 2



ICAM



1993

2003

R-CLEAR EAR







CLEAR...

- Uses real time, relational information to
 - drive operations,
 - •inform policy decisions, and
 - strengthen partnerships.
- Solves crimes that were unsolvable before.
- Guides police when and where they are needed to stop criminals in their tracks.
- Shares data with law enforcement partners to solve crimes.
- Shares information with citizens.



Technology Update

- Largest police database in US
- "Model System"
- -450 law enforcement agencies
- -130 Cook County agencies for full arrest processing
- Illinois, Indiana, Wisconsin, Minnesota, Iowa, Washington DC
- •16,000 internal CPD users
- 17,000 external local, state, federal users
- Boston, LA, Dallas, Jefferson Parish, are considering basing development efforts on CLEAR

The Chicago Police Department is recognized as a technology leader.



The 2006 IACP iXP Leadership in Technology Award

District Intelligence Bulletin

Chicago Police Department www.chicagopolice.org/dibs/

23RD DISTRICT, TOWN HALL

HOME FEEDBACK

Page 1 of 2 Sunday, July 29, 2007 Select District 023



District Hot Spots

Level 1 Deployment Area

LAWRENCE TO MONTROSE / MARINE DR TO MALDEN

Upcoming Beat Meetings

Beat	Date	Location
2331	1 Aug 7:00 PM	867 W. BUCKINGHAM
2322	2 Aug 7:00 PM	
2311	7 Aug 7:00 PM	

Drug Selling Locations Last 30 Days

Block	# Calls
4700 N MALDEN ST	7
4500 N SHERIDAN RD	5
4400 N RACINE AV	4
4600 N MALDEN ST	4
900 W SUNNYSIDE AV	3
1300 W LELAND AV	3
800 W SUNNYSIDE AV	2
900 WWILSON AV	2
1000 W ADDISON ST	2
1000 W SUNNYSIDE AV	2

Shots Fired Locations Last 30 Days

Gang Disturbance Locations Last 30 Days

Block	#Calls	Block	# Cal
4200 N BROADWAY	3	800 W CUYLER AV	2
800 W ROSCOE ST	1	4200 N MARINE DR	2
800 W LAKESIDE PL	1	4700 N CLARK ST	1
800 W IRVING PARK RD	1	4500 N MAGNOLIA AV	1
800 W EASTWOOD AV	1	4400 N MALDEN ST	1
800 W BUENA AV	1	4300 N LSD MONTROSE AV ER	1
800 W ALDINE AV (CHA - SH	1	4100 N CLARENDON AV	1
600 W IRVING PARK RD	1	3700 N SHEFFIELD AV	1
400 WWRIGHTWOOD AV	1	1000 W ADDISON ST	1
400 W WELLINGTON AV	1	800 W EASTWOOD AV	1

Wanted









Warrant # CM014816

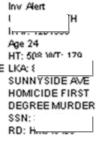



Warrant # CM010865



C E
II
Age 21
HT: 511 W/T: 165
LKA: SIDE
PL
HOMICIDE FIRST
DEGREENIERER
SSN:
RD: HN228132

Inv Alert









DOB 10 Oct 73

HT: 505 W/T: 130

	Warrant # CKD165	88
N		- I
	N #. 1007011	
	DOB 15 Sep 71	
	HT: 600 VACT: 160	
	LKA:	DΝ
	AV	•
4	PROST 720ILCS5	11
	14A D	
	SSN:	
	RD:	

Most Recent Shootings / Homicides

I		
Address	Beat Incident Date Related Conflict	Classification
841 W IRVING PARK RD	2324 17 Jun 07	HOMICIDE FIRST DEGREE MURDER
822 W CUYLER AVE	2322 31 Mar 07	BATTERY AGGRAVATED: HANDGUN
820 W LAKESIDE PL	2312 15 Mar 07	HOMICIDE FIRST DEGREE MURDER
1111 W WILSON AVE	2311 13 Mar 07	BATTERY AGGRAVATED: HANDGUN
3553 N FREMONT ST	2331 10 Mar 07	HOMICIDE FIRST DEGREE MURDER
4759 N BROADWAY	2312 4 Dec 06	TRAFFIC ACCIDENT SERIOUS PERSONAL INJURY ACCIDENT (NON HIT AND RUN)
919 W LELAND AVE	2312 2 Dec 06	HOMICIDE FIRST DEGREE MURDER
1050 W WILSON AVE	2312 24 Nov 06	BATTERY AGGRAVATED: HANDGUN
1004 W WILSON AVE	2312 30 Sep 06	BATTERY AGGRAVATED: HANDGUN

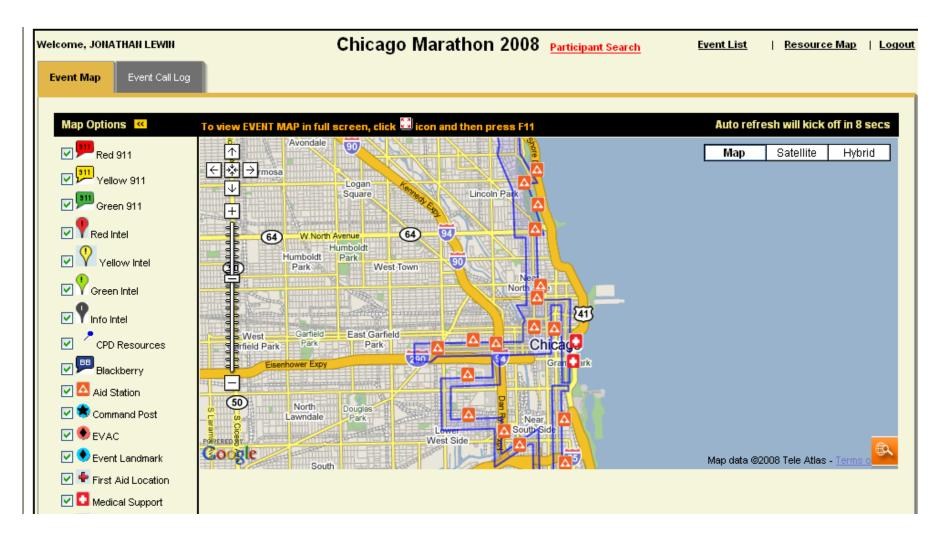
Additional Intelligence

Last Updated: 23 Jul 2007

CVL'S MAY BE PUSHING BPS FROM THE 23RD DIST. TO THE NORTH OF LAWRENCE AVE INTO THE TWENTIETH DISTRICT.

G/D | IS WANTED FOR A HOMICIDE | AS BEEN KNOWN TO HANG OUT IN THE AREA OF SHERIDAN + MONTROSE. CLARK AND WINEMAC L/K'S HAVE BEEN ACTIVE. BLACK P STONES HAVE BEEN HANGING OUT ON THE 1200 BLOCK OF SUNNYSIDE AFTER BEING PUSHED OUT OF BRONCO BILLY PLAYLOT 4437 MAGNOLIA. IMPERIAL GANGSTERS FROM THE 25TH DISTRICT MAY RETALIATE AGAINST THE SPANISH GANGSTER DISCIPLES FOR SHOOTING OF AN I/G, THE OFFENDER IN THIS SHOOTING IS IN CUSTODY. BLACK I 1579230 IS WANTED FOR RESISTING ARREST, LAST KNOWN ADDRESS 4628 CLIFTON.

Chicago Marathon



CPIC

- Uses real-time analytics to solve crime.
- All-crime, All-hazard approach.



"Nothing less than phenomenal," "best practice" "big city model" - DRAFT Dept of Homeland Security Report, site visits to 25 Fusion Centers, John Johnson, DHS



Technology Update

- CLEAR functions available on 5,000 desktop computers and new Portable Data Terminals using high-speed Broadband wireless network
- Blackberries

New PDTs are now being installed in districts throughout the city.







Technology Update

Mobile Video Resources



Helicopter and Trucks can transmit video back to police HQ, 911 center

Satellite, Microwave, and Cellular Wireless

Used at major demonstrations, other events















CLEARpath

Building Safer Communities.

Get Involved in CAPS ▶ Community ▶ Online Services ▶ News ▶ Inside the CPD ▶ Checkerboard Chat Home

English o Español

You are here: ClearPath > Comm

Community Concerns

Community Links

Community Map

Community Resource Directory

Community Success Stories

Crime Prevention

Current Threat Level

Districts

Domestic Violence

Gang Awareness

Get Safe



Go



Find My District

Get Involved!

Help Fight Crime in Your Neighborhood!

Report a concern about an issue affecting your neighborhood

Compliment or make a complaint about a police officer

Community Resources

Be a good neighbor! Register Your Block Club

Stop Crime!



A community concern can be defined as a concern or issue brought to the attention of the Chicago Police Department by residents of the community. It should be criminal, quality of life or neighborhood disorder in nature, which affects more than one person and should be addressed by the police, city services and the community.

By working together, the police and the community can address concerns and prioritize crime and disorder by sharing the responsibility for the development and implementation of proactive problem solving strategies to identify chronic issues. Our objective is to develop an approach which successfully conquers and eliminates each concern in order to provide a more appropriate, way of effectively responding to neighborhood problems.

The police in each geographical district are working in collaboration with various members of the community, both business and residential to provide advice and explore different ways of decreasing incidents and fear of crime within their communities.

To learn more about how you can help, contact your local CAPS office. All participation is welcome!

Community Concerns Mapping

Report Your Community Concerns



mmunit



Outcomes

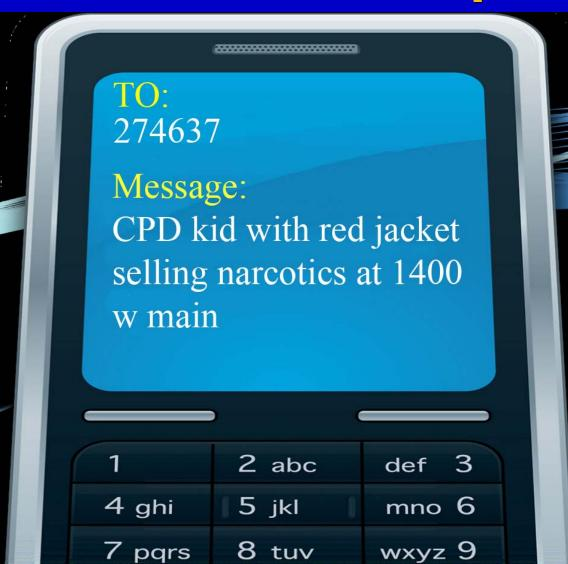
"The website... was received with open arms by both police and community participants."

Participants said it was "friendly," "easy to use," "very informative," and offered "easy accessibility to a lot of information."

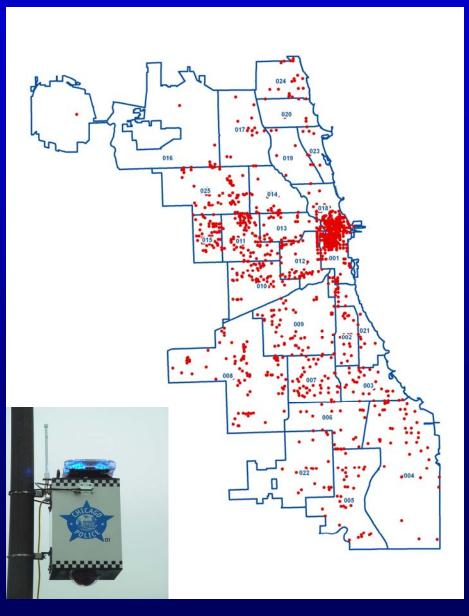
Building Trust and a Police-Community Website: An Assessment of the CLEARpath Planning and Community Engagement Process

Amie M. Schuck, PhD and Dennis Rosenbaum, PhD Center for Research in Law and Justice University of Illinois at Chicago

Text — To -Tip



Police Observation Device (POD)



- Installed in every neighborhood of the city
- Largest wireless surveillance camera network in US
- Remote monitoring
- Integrates cameras from a variety of sources



CLEARpath

www.ChicagoPolice.org